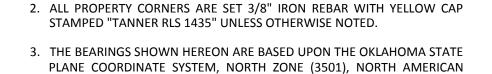
### DRAFT FINAL PLAT

# Meadow Creek

PART OF THE NORTHWEST QUARTER OF THE NORTHWEST QUARTER (NW/4 NW/4) OF SECTION THIRTY-FOUR (34) TOWNSHIP EIGHTEEN (18) NORTH, RANGE TWELVE (12) EAST, OF THE INDIAN MERIDIAN



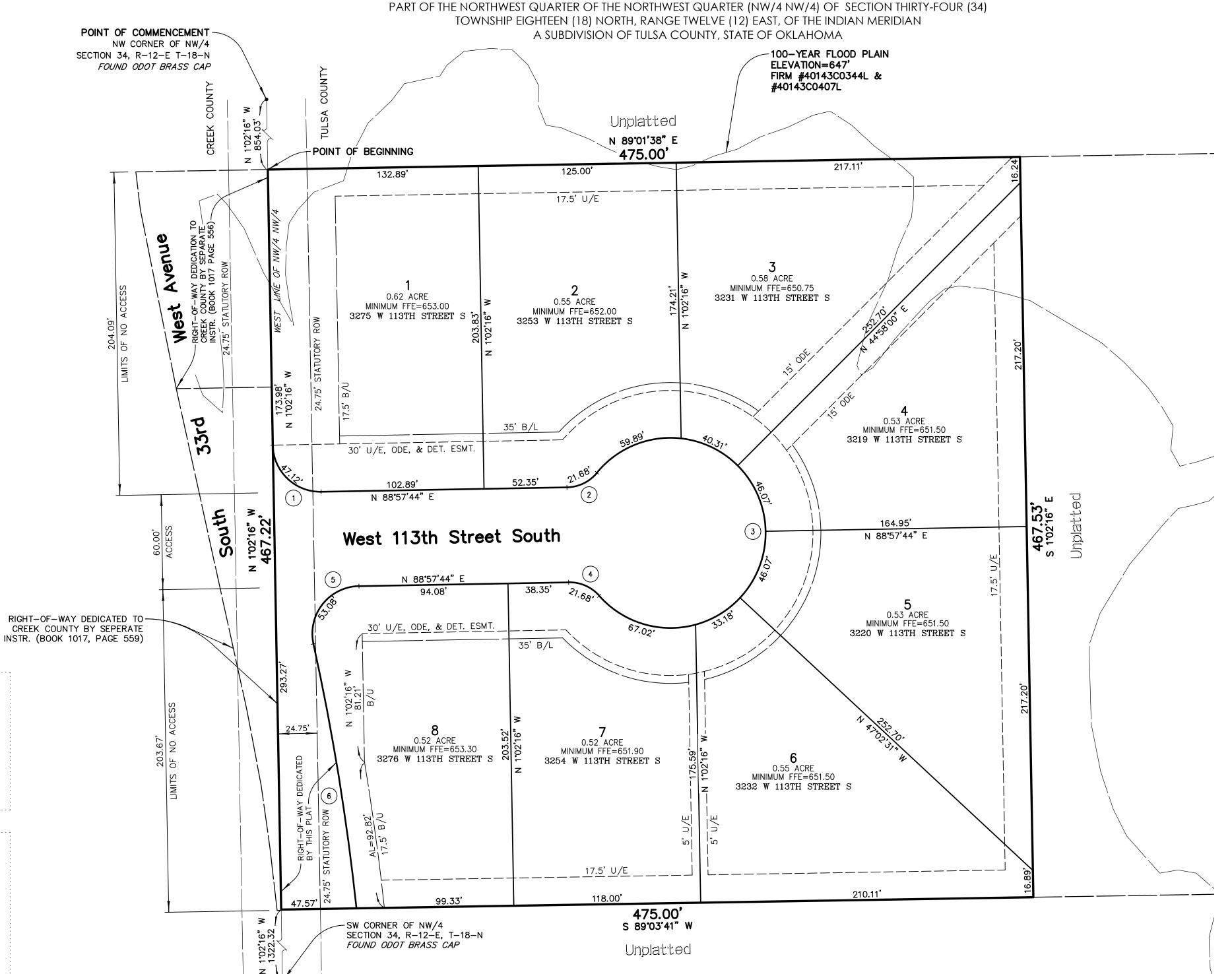
1. THIS PLAT MEETS THE OKLAHOMA MINIMUM STANDARDS FOR THE

PRACTICE OF LAND SURVEYING AS ADOPTED BY THE OKLAHOMA STATE BOARD OF REGISTRATION FOR PROFESSIONAL ENGINEERS AND LAND

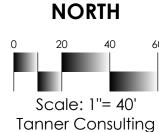
Notes:

DATUM 1983 (NAD83).

- 4. ALL LOTS SHALL BE ENTITLED TO ONE VEHICULAR DRIVEWAY WHICH SPANS THE BAR DITCH. WHERE SPANNING THE BAR DITCH, DRIVEWAYS SHALL NOT EXCEED 18' IN WIDTH.
- 5. ALL DRIVEWAYS SHALL BE SERVED BY TWO 24" PIPES. SUCH PIPES SHALL BE EITHER REINFORCED CONCRETE PIPES MEETING THE SPECIFICATIONS SET FORTH IN ASTM C76, ADS HP-STORM, OR A PROVEN EQUIVALENT. PIPES SHALL TERMINATE ON EITHER END OF THE DRIVEWAY WITH A 90° HEADWALL.
- 6. ADDRESSES SHOWN ON THIS PLAT ARE ACCURATE AT THE TIME THE PLAT WAS FILED. ADDRESSES ARE SUBJECT TO CHANGE AND SHOULD NEVER BE RELIED ON IN PLACE OF THE LEGAL DESCRIPTION.
- 7. ACCESS AT THE TIME OF THE PLAT WAS PROVIDED BY SOUTH 33RD WEST AVENUE (S 33RD W AVE), RIGHT OF WAY TO BE DEDICATED BY THIS PLAT
- 8. ALL DWELLINGS SHALL BE CONSTRUCTED IN ACCORDANCE WITH THE MINIMUM FINISHED FLOOR ELEVATIONS AS SHOWN HEREON, EXCEPT AS OTHERWISE PERMITTED BY TULSA COUNTY. MINIMUM FINISHED FLOOR ELEVATIONS ARE PER THE APPROVED GRADING PLANS AND EXCEED MINIMUM TULSA COUNTY FLOODPLAIN FREEBOARD REQUIREMENTS







**LEGEND** 

ARC LENGTH **BUILDING LINE** B/U **BUILDING LINE & UTILITY EASEMENT** BK PG **BOOK & PAGE** DET DETENTION **ESMT** EASEMENT FFE FINISHED FLOOR ELEVATION LNA LIMITS OF NO ACCESS OVERLAND DRAINAGE EASEMENT

ODE ROW RIGHT OF WAY SEC SECTION U/E UTILITY EASEMENT

R 12 E



### **SUBDIVISION CONTAINS:**

EIGHT (8) LOTS IN ONE (1) BLOCK

Scale: 1"= 2000'

GROSS SUBDIVISION AREA: 5.097 ACRES

### OWNER:

### Jenks Land, LLC

AN OKLAHOMA LIMITED LIABILITY COMPANY MIKE WALLACE, MANAGER 114 South 3rd Street Jenks, Oklahoma 74037 Phone: (918)298-6100 Email: miketulsa@aol.com

### SURVEYOR/ENGINEER:

**ENDORSEMENT OF APPROVAL** 

Tulsa Metropolitan Area Planning Commission

The approval of this Final Plat will expire one

year from the date of County Commission

approval if not filed in the Office of the

County Clerk before that date.

TMAPC/INCOG

COUNTY ENGINEER

Approval Date:

### Tanner Consulting, L.L.C.

DAN E. TANNER, P.L.S. NO. 1435 OK CA NO. 2661, EXPIRES 6/30/2017 5323 South Lewis Avenue Tulsa, Oklahoma 74105 Phone: (918)745-9929 Email: dan@tannerbaitshop.com

CURVE	LENGTH(L)	RADIUS(R)	$DELTA(\Delta)$	CHORDBRG	CHORDDIS
1	47.12'	30.00'	90°00'00"	N46°02'16"W	42.43'
2	21.68'	25.00'	49°40'47"	N64°07'21"E	21.00'
3	292.54'	60.00'	279°21'34"	N1°02'16"W	77.65'
4	21.68'	25.00'	49°40'47"	N66°11'52"W	21.00'
5	53.08'	30.00'	101°21'57"	N38°16'46"E	46.42'
6	169.26'	1537.64'	6°18'25"	N9°15'00"W	169.17'

### DRAFT FINAL PLAT

# Meadow Creek

PART OF THE NORTHWEST QUARTER OF THE NORTHWEST QUARTER (NW/4 NW/4) OF SECTION THIRTY-FOUR (34) TOWNSHIP EIGHTEEN (18) NORTH, RANGE TWELVE (12) EAST, OF THE INDIAN MERIDIAN A SUBDIVISION OF TULSA COUNTY, STATE OF OKLAHOMA

### DEED OF DEDICATION AND RESTRICTIVE COVENANTS

### KNOW ALL MEN BY THESE PRESENTS:

THAT JENKS LAND, LLC, IS THE OWNER OF THE FOLLOWING DESCRIBED LAND SITUATED IN THE TULSA COUNTY, STATE OF OKLAHOMA, TO-WIT:

A TRACT OF LAND IN THE NORTHWEST QUARTER (NW/4) OF SECTION THIRTY-FOUR (34), TOWNSHIP EIGHTEEN (18) NORTH, RANGE TWELVE (12) EAST OF THE INDIAN BASE AND MERIDIAN, TULSA COUNTY, STATE OF OKLAHOMA AND BEING A PORTION OF THAT SAME TRACT OF LAND DESCRIBED BY METES AND BOUNDS IN GENERAL WARRANTY DEED, RECORDED DECEMBER 17, 2014 AS DOCUMENT # 2014113056 AT THE TULSA COUNTY CLERK'S OFFICE AND IS MORE PARTICULARLY DESCRIBED AS FOLLOWS, TO-WIT:

COMMENCING AT THE NORTHWEST CORNER OF SAID NW/4, THENCE SOUTH 01°02' 15" EAST ALONG THE WEST LINE THEREOF A DISTANCE OF 854.03 FEET TO THE POINT OF BEGINNING, THENCE NORTH 89°01'38" EAST A DISTANCE OF 475.00 FEET; THENCE SOUTH 01°02'16" EAST A DISTANCE OF 467.53 FEET, THENCE SOUTH 89°03'41" WEST A DISTANCE OF 475.00 FEET TO A POINT ON SAID WEST LINE, THENCE NORTH 01°02'16" WEST ALONG SAID WEST LINE A DISTANCE OF 467.22 FEET TO THE POINT OF BEGINNING.

### CONTAINING 222,010 SQUARE FEET OR 5.097 ACRES OF LAND MORE OR LESS.

AND THAT JENKS LAND, LLC, HERINAFTER REFERRED TO AS "OWNER", HAS CAUSED THE ABOVE DESCRIBED LAND TO BE SURVEYED, STAKED, PLATTED AND SUBDIVIDED INTO LOTS AND BLOCKS IN CONFORMITY WITH THE ACCOMPANYING PLAT AND HAS DESIGNATED THE SUBDIVISION AS "MEADOW CREEK," A SUBDIVISION WITHIN TULSA COUNTY, OKLAHOMA.

### **SECTION I. EASEMENTS AND UTILITIES**

### A. PUBLIC STREETS AND UTILITY EASEMENTS

THE OWNER HEREBY DEDICATES TO THE PUBLIC THE STREET RIGHTS-OF-WAY DEPICTED ON THE ACCOMPANYING PLAT. THE OWNER FURTHER DEDICATES TO THE PUBLIC THE UTILITY EASEMENTS DESIGNATED AS "U/E" OR "UTILITY EASEMENT" FOR THE SEVERAL PURPOSES OF CONSTRUCTING, MAINTAINING, OPERATING, REPAIRING, REPLACING, AND/OR REMOVING ANY AND ALL PUBLIC UTILITIES. INCLUDING STORM SEWERS. SANITARY SEWERS. TELEPHONE AND COMMUNICATION LINES. ELECTRIC POWER LINES AND TRANSFORMERS, GAS LINES, WATER LINES AND CABLE TELEVISION LINES, TOGETHER WITH ALL FITTINGS, INCLUDING THE POLES, WIRES, CONDUITS, PIPES, VALVES, METERS, MANHOLES AND EQUIPMENT FOR EACH OF SUCH FACILITIES AND ANY OTHER APPURTENANCES THERETO, WITH THE RIGHTS OF INGRESS AND EGRESS TO AND UPON THE UTILITY EASEMENTS FOR THE USES AND PURPOSES STATED, PROVIDED THE OWNER RESERVES THE RIGHT TO CONSTRUCT, MAINTAIN, OPERATE, LAY AND REPAIR OR REPLACE WATER LINES AND SEWER LINES, TOGETHER WITH THE RIGHT OF INGRESS AND EGRESS FOR SUCH CONSTRUCTION, MAINTENANCE, OPERATION, LAYING, REPAIRING AND RE-LAYING OVER, ACROSS AND ALONG ALL OF THE UTILITY EASEMENTS DEPICTED ON THE PLAT, FOR THE PURPOSE OF FURNISHING WATER AND/OR SEWER SERVICES TO AREAS DEPICTED ON THE PLAT. THE OWNER HEREIN IMPOSES A RESTRICTIVE COVENANT, WHICH COVENANT SHALL BE BINDING ON EACH LOT OWNER AND SHALL BE ENFORCEABLE BY THE COUNTY OF TULSA, OKLAHOMA, AND BY THE SUPPLIER OF ANY AFFECTED UTILITY SERVICE, THAT WITHIN THE UTILITY EASEMENTS DEPICTED ON THE ACCOMPANY PLAT NO BUILDING. STRUCTURE OR OTHER ABOVE OR BELOW GROUND OBSTRUCTION THAT INTERFERES WITH STATED USES AND PURPOSES OF THE UTILITY EASEMENTS SHALL BE PLACED, ERECTED, INSTALLED OR MAINTAINED, PROVIDED NOTHING HEREIN SHALL BE DEEMED TO PROHIBIT DRIVES, PARKING AREAS, LANDSCAPING AND CUSTOMARY SCREENING FENCES WHICH DO NOT CONSTITUTE AN OBSTRUCTION.

### B. UTILITY SERVICE:

- OVERHEAD LINES FOR THE SUPPLY OF ELECTRIC, TELEPHONE AND CABLE TELEVISION SERVICES MAY BE LOCATED WITHIN THE UTILITY EASEMENTS ALONG SOUTH 33RD WEST AVENUE. ELSEWHERE THROUGHOUT THE SUBDIVISION, ALL SUPPLY LINES INCLUDING ELECTRIC, TELEPHONE, CABLE TELEVISION AND GAS LINES SHALL BE LOCATED UNDERGROUND IN EASEMENTS DEDICATED FOR GENERAL UTILITY SERVICE AS DEPICTED ON THE ACCOMPANYING PLAT. SERVICE PEDESTALS AND TRANSFORMERS, AS SOURCES OF SUPPLY AT SECONDARY VOLTAGES, MAY ALSO BE LOCATED IN GENERAL UTILITY EASEMENTS.
- UNDERGROUND SERVICE CABLES AND GAS SERVICE LINES TO ALL STRUCTURES WITHIN THE SUBDIVISION MAY BE EXTENDED FROM THE NEAREST GAS MAIN, SERVICE PEDESTAL OR TRANSFORMER TO THE POINT OF USAGE DETERMINED BY THE LOCATION AND CONSTRUCTION OF SUCH STRUCTURE UPON THE LOT, PROVIDED UPON INSTALLATION OF A SERVICE CABLE OR GAS SERVICE LINE TO A PARTICULAR STRUCTURE, THE SUPPLIER OF SERVICE SHALL THEREAFTER BE DEEMED TO HAVE A DEFINITIVE, PERMANENT, EFFECTIVE AND NON-EXCLUSIVE EASEMENT ON THE LOT, COVERING A 5 FOOT STRIP EXTENDING 2.5 FEET ON EACH SIDE OF THE SERVICE CABLE OR LINE EXTENDING FROM THE GAS MAIN, SERVICE PEDESTAL OR TRANSFORMER TO THE SERVICE ENTRANCE ON THE STRUCTURE.
- THE SUPPLIER OF ELECTRIC, TELEPHONE, CABLE TELEVISION AND GAS SERVICE, THROUGH ITS AGENTS AND EMPLOYEES, SHALL AT ALL TIMES HAVE THE RIGHT OF ACCESS TO ALL UTILITY EASEMENTS SHOWN ON THE PLAT OR OTHERWISE PROVIDED FOR IN THIS DEED OF DEDICATION FOR THE PURPOSE OF INSTALLING, MAINTAINING, REMOVING OR REPLACING ANY PORTION OF THE UNDERGROUND ELECTRIC, TELEPHONE, CABLE TELEVISION OR GAS FACILITIES INSTALLED BY THE SUPPLIER OF THE UTILITY SERVICE.
- THE OWNER OF ANY LOT SHALL BE RESPONSIBLE FOR THE PROTECTION OF THE UNDERGROUND SERVICE FACILITIES LOCATED ON THE OWNER'S LOT AND SHALL PREVENT THE ALTERATION OF GRADE OR ANY CONSTRUCTION ACTIVITY

WHICH WOULD INTERFERE WITH THE ELECTRIC, TELEPHONE, CABLE TELEVISION OR GAS FACILITIES. EACH SUPPLIER OF THESE SERVICES SHALL BE RESPONSIBLE FOR ORDINARY MAINTENANCE OF UNDERGROUND FACILITIES, BUT THE OWNER OF THE LOT SHALL PAY FOR DAMAGE OR RELOCATION OF SUCH FACILITIES CAUSED OR NECESSITATED BY ACTS OF THE OWNER OF THE LOT OR THE OWNER OF THE LOT'S AGENTS OR CONTRACTORS.

THE COVENANTS SET FORTH IN THIS SUBSECTION SHALL BE ENFORCEABLE BY EACH SUPPLIER OF THE ELECTRIC, TELEPHONE, CABLE TELEVISION OR GAS SERVICE AND THE OWNER OF ANY LOT AGREES TO BE BOUND BY THESE COVENANTS .

### C. GAS SERVICE:

- THE SUPPLIER OF GAS SERVICE THROUGH ITS AGENTS AND EMPLOYEES SHALL AT ALL TIMES HAVE THE RIGHT OF ACCESS TO ALL UTILITY EASEMENTS SHOWN ON THE PLAT OR AS OTHERWISE PROVIDED FOR IN THIS DEED OF DEDICATION FOR THE PURPOSE OF INSTALLING, REMOVING, REPAIRING, OR REPLACING ANY PORTION OF THE FACILITIES INSTALLED BY THE SUPPLIER OF GAS SERVICE.
- THE OWNER OF THE LOT SHALL BE RESPONSIBLE FOR THE PROTECTION OF THE UNDERGROUND GAS FACILITIES LOCATED IN THEIR LOT AND SHALL PREVENT THE ALTERATION OF GRADE OR ANY OTHER CONSTRUCTION ACTIVITY WHICH WOULD INTERFERE WITH THE GAS SERVICE. THE SUPPLIER OF THE GAS SERVICE SHALL BE RESPONSIBLE FOR THE ORDINARY MAINTENANCE OF SAID FACILITIES, BUT THE OWNER OF THE LOT SHALL PAY FOR DAMAGE OR RELOCATION OF FACILITIES CAUSED OR NECESSITATED BY ACTS OF THE OWNER OF THE LOT, OR ITS AGENTS OR CONTRACTORS.
- THE FOREGOING COVENANTS SET FORTH IN THIS PARAGRAPH SHALL BE ENFORCEABLE BY THE SUPPLIER OF THE GAS SERVICE AND THE OWNERS OF THE LOTS AGREE TO BE BOUND BY THESE COVENANTS.

### D. WATER, PRIVATE SANITARY SEWER SYSTEM, AND STORM SEWER SERVICE:

- THE OWNER OF ANY LOT SHALL BE RESPONSIBLE FOR THE PROTECTION OF THE PUBLIC WATER MAINS, SANITARY SEWER SYSTEMS, AND STORM WATER DRAINAGE FACILITIES LOCATED THE OWNER'S LOT.
- WITHIN THE UTILITY EASEMENTS DEPICTED ON THE ACCOMPANYING PLAT, THE ALTERATION OF GRADE FROM THE CONTOURS EXISTING UPON THE COMPLETION OF THE INSTALLATION OF A PUBLIC WATER MAIN, ANY CONSTRUCTION ACTIVITY WHICH, IN THE JUDGMENT OF TULSA COUNTY, WOULD INTERFERE WITH PUBLIC WATER MAINS, PRIVATE SANITARY SEWER SYSTEMS, AND STORM SEWERS DRAINAGE FACILITIES SHALL BE PROHIBITED.
- CREEK RURAL WATER DISTRICT #2, OR ITS SUCCESSORS, SHALL BE RESPONSIBLE FOR ORDINARY MAINTENANCE OF PUBLIC WATER MAINS, BUT THE OWNER WILL PAY FOR DAMAGE OR RELOCATION OF SUCH FACILITIES CAUSED OR NECESSITATED BY ACTS OF THE OWNER, HIS AGENT OR CONTRACTORS.
- 4. CREEK RURAL WATER DISTRICT #2, OR ITS SUCCESSORS, THROUGH ITS PROPER AGENTS AND EMPLOYEES, SHALL AT ALL TIMES HAVE RIGHT OF ACCESS WITH THEIR EQUIPMENT TO ALL EASEMENTS SHOWN ON SAID PLAT, OR PROVIDED FOR IN THIS DEED OF DEDICATION FOR THE PURPOSE OF INSTALLING, MAINTAINING, REMOVING OR REPLACING ANY PORTION OF THEIR RESPECTIVE UNDERGROUND WATER FACILITIES.
- THE FOREGOING COVENANTS SET FORTH IN THE ABOVE PARAGRAPHS SHALL BE ENFORCEABLE BY THE TULSA COUNTY, OKLAHOMA, OR ITS SUCCESSORS, CREEK RURAL DISTRICT #2 AND THE OWNERS OF EACH LOT AGREES TO BE BOUND BY THESE COVENANTS.
- SANITARY SEWER DISPOSAL: SEWAGE SHALL BE DISPOSED OF BY INDIVIDUAL ON-SITE OKLAHOMA DEPARTMENT OF ENVIRONMENTAL QUALITY (ODEQ) APPROVED AEROBIC SEWAGE DISPOSAL SYSTEMS. NO OTHER ONSITE SEWAGE DISPOSAL SYSTEMS SHALL BE ALLOWED WITHOUT WRITTEN APPROVAL FROM THE DEVELOPER. ALL SEWAGE DISPOSAL SYSTEMS SHALL BE INSTALLED AND MAINTAINED IN ACCORDANCE WITH THE RULES AND REGULATIONS SET FORTH BY THE OKLAHOMA DEPARTMENT OF ENVIRONMENTAL QUALITY.

### E. LOT SURFACE DRAINAGE:

EACH LOT SHALL RECEIVE AND DRAIN, IN AN UNOBSTRUCTED MANNER, THE STORM WATER FROM LOTS AND DRAINAGE AREAS OF HIGHER ELEVATION. NO LOT OWNER SHALL CONSTRUCT OR PERMIT TO BE CONSTRUCTED ANY FENCING OR OTHER OBSTRUCTIONS WHICH WOULD IMPAIR THE DRAINAGE OF STORM AND SURFACE WATERS OVER AND ACROSS THE OWNER'S LOT OR WITHIN THE BORROW DITCH DRAINAGE SYSTEM. THE FOREGOING COVENANTS SET FORTH IN THIS PARAGRAPH SHALL BE ENFORCEABLE BY ANY AFFECTED LOT OWNERS AND BY TULSA COUNTY, OKLAHOMA.

### F. PAVING AND LANDSCAPING WITHIN EASEMENTS:

THE OWNER OF ANY LOT DEPICTED ON THE ACCOMPANYING PLAT SHALL BE RESPONSIBLE FOR THE REPAIR OF DAMAGE TO LANDSCAPING AND PAVING OCCASIONED BY INSTALLATION OR NECESSARY MAINTENANCE OF UNDERGROUND WATER, SANITARY SEWER, STORM SEWER, NATURAL GAS, COMMUNICATION, CABLE TELEVISION OR ELECTRIC FACILITIES WITHIN THE EASEMENT AREAS DEPICTED UPON THE ACCOMPANYING PLAT, PROVIDED THAT THE SUPPLIER OF THE UTILITY SERVICE SHALL USE REASONABLE CARE IN THE PERFORMANCE OF SUCH ACTIVITIES.

### G. LIMITS OF NO ACCESS:

THE OWNERS HEREBY RELINQUISH RIGHTS OF VEHICULAR INGRESS OR EGRESS FROM ANY PORTION OF THE PROPERTY ADJACENT TO SOUTH 33RD WEST AVENUE WITHIN THE BOUNDS DESIGNATED AS "LIMITS OF NO ACCESS" (L.N.A.) ON THE ACCOMPANYING PLAT, WHICH "LIMITS OF NO ACCESS" MAY BE AMENDED OR

RELEASED BY THE TULSA METROPOLITAN AREA PLANNING COMMISSION, OR ITS SUCCESSOR, AND WITH THE APPROVAL OF THE TULSA COUNTY ENGINEER, OR AS OTHERWISE PROVIDED BY THE STATUTES AND LAWS OF THE STATE OF OKLAHOMA PERTAINING THERETO, AND THE LIMITS OF NO ACCESS ABOVE ESTABLISHED SHALL BE ENFORCEABLE BY TULSA COUNTY, OKLAHOMA.

### SIDEWALKS:

SIDEWALKS ARE TO BE CONSTRUCTED ALONG ALL PUBLIC STREETS AS REQUIRED BY THE TULSA COUNTY ENGINEER.

### DETENTION EASEMENT AND OVERLAND DRAINAGE EASEMENT:

- 1. THE OWNERS DO HEREBY DEDICATE TO THE PUBLIC PERPETUAL EASEMENTS ON, OVER, AND ACROSS THOSE AREAS DEPICTED ON THE ACCOMPANYING PLAT AS "DETENTION EASEMENT" OR "DET. ESMT." FOR THE PURPOSES OF PERMITTING STORMWATER DETENTION, OVERLAND FLOW, CONVEYANCE AND DISCHARGE OF STORM WATER RUNOFF FROM VARIOUS LOTS WITHIN THE SUBDIVISION AND FROM PROPERTIES OUTSIDE THE SUBDIVISION.
- THE OWNERS DO HEREBY DEDICATE TO THE PUBLIC PERPETUAL EASEMENTS ON, OVER, AND ACROSS THOSE AREAS DEPICTED ON THE ACCOMPANYING PLAT AS "OVERLAND DRAINAGE EASEMENT" OR "ODE" FOR THE PURPOSES OF PERMITTING OVERLAND FLOW, CONVEYANCE AND DISCHARGE OF STORM WATER RUNOFF FROM VARIOUS LOTS WITHIN THE SUBDIVISION AND FROM PROPERTIES OUTSIDE THE SUBDIVISION. DRAINAGE FACILITIES LOCATED WITHIN OVERLAND DRAINAGE EASEMENTS SHALL BE CONSTRUCTED IN ACCORDANCE WITH THE ADOPTED STANDARDS OF TULSA COUNTY, OKLAHOMA, AND PLANS AND SPECIFICATIONS APPROVED BY THE DEPARTMENT OF TULSA COUNTY ENGINEER.
- NO FENCE, WALL, BUILDING OR OTHER CONSTRUCTION MAY BE PLACED OR MAINTAINED WITHIN A DETENTION EASEMENT OR OVERLAND DRAINAGE EASEMENT NOR SHALL THERE BE ANY ALTERATION OF THE GRADE IN THESE EASEMENTS UNLESS APPROVED BY THE TULSA COUNTY ENGINEER. PROVIDED THAT THE PLANTING OF TURF SHALL NOT REQUIRE THE APPROVAL OF THE TULSA COUNTY ENGINEERS OFFICE.

### **DRIVEWAYS:**

ALL DRIVEWAYS INTO A LOT SHALL BE CONSTRUCTED OF CONCRETE AND SHALL NOT EXCEED EIGHTEEN (18) FEET IN WIDTH. EACH DRIVEWAY WILL HAVE EITHER A UNIFORM CONCRETE HEADWALL APPROVED BY THE DEVELOPER OR THE HEADWALL WILL BE CONSTRUCTED OF MASONRY TO MATCH THE BRICK OF THE HOME. EACH DRIVEWAY SHALL BE SERVICED BY TWO DRAINAGE CULVERTS CONFORMING TO STANDARDS SET FORTH IN ASTM C76 FOR CLASS III, WALL B REINFORCED CONCRETE PIPE. THE ENDS OF SUCH CULVERTS SHALL NOT EXTEND BEYOND THE HEADWALLS. THE INTERNAL DIAMETER OF SUCH CULVERTS SHALL BE TWENTY-FOUR (24) INCHES AND SUCH CULVERTS SHALL BE CAREFULLY SET ON GRADE SO AS TO PERMIT THE FREE FLOW OF STORMWATER THROUGH THE CULVERT.

### **SECTION II. PLANNED UNIT DEVELOPMENT**

WHEREAS, PUD 839 WAS SUBMITTED AS A PLANNED UNIT DEVELOPMENT PURSUANT TO SECTIONS 1100-1170 OF THE TULSA COUNTY ZONING CODE, AND

WHEREAS PUD 839 WAS RECOMMENDED FOR APPROVAL BY THE TULSA METROPOLITAN AREA PLANNING COMMISSION ON AUGUST 18, 2015 AND APPROVED BY THE BOARD OF COUNTY COMMISSIONERS, TULSA COUNTY, OKLAHOMA ON NOVEMBER 2, 2015 THE IMPLEMENTING RESOLUTION NO. 236270, PUBLISHED NOVEMBER 6, 2015, AND

WHEREAS. THE OWNER DESIRES TO ESTABLISH RESTRICTIONS FOR THE PURPOSE OF ACHIEVING AN ORDERLY DEVELOPMENT FOR THE MUTUAL BENEFIT OF THE OWNER, ITS SUCCESSORS IN TITLE AND TULSA COUNTY, OKLAHOMA, AND

WHEREAS THE PLANNED UNIT DEVELOPMENT PROVISIONS FOR THE TULSA COUNTY ZONING CODE REQUIRE THE ESTABLISHMENT OF COVENANTS OF RECORD INURING TO AND ENFORCEABLE BY TULSA COUNTY, OKLAHOMA SUFFICIENT TO ASSURE CONTINUED COMPLIANCE WITH THE APPROVED PLANNED UNIT DEVELOPMENT AND AMENDMENTS THERETO.

THEREFORE, THE OWNER DOES HEREBY IMPOSE THE FOLLOWING RESTRICTIONS AND COVENANTS WHICH SHALL BE COVENANTS RUNNING WITH THE LAND AND SHALL BE BINDING UPON THE OWNER, ITS SUCCESSORS IN TITLE AND SHALL BE ENFORCEABLE BY OWNER, ANY PERSON OWNING A LOT IN "MEADOW CREEK" AND BY TULSA COUNTY, OKLAHOMA AS HEREINAFTER SET FORTH.

### **DEVELOPMENT STANDARDS**

PERMITTED USES: USES PERMITTED AS A MATTER OF RIGHT IN RE, ZONING DISTRICT IN THE TULSA COUNTY ZONING CODE, INCLUDING LANDSCAPED FEATURES AND RECREATIONAL FACILITIES.

GROSS LAND AREA:	222,010 SF	5.097 AC
NET LAND AREA:	214,399 SF	4.922 AC
MAXIMUM NUMBER OF LOTS:		8 LOTS
MINIMUM LOT WIDTH*:		95 FT
MINIMUM LOT SIZE:		21,780 SQFT

MINIMUM LIVABILITY SPACE REQUIRED (PER LOT):	12,000 SQFT
MINIMUM BUILDING SETBACKS: FRONT YARD: (MINIMUM FRONT YARD SETBACK WAS INCREASED TO 35' AS SHOWN ON THE FACE	25 FT
OF THE PLAT TO ACCOMODATE ROADWAY AND STORM WATER DRAINAGE SYSTEM)	
MINIMUM SIDE YARD **: SIDE YARD ABUTTING A STREET ***:	5 FT & 5 FT 15 FT
REAR YARD:	20 FT
MAXIMUM BUILDING HEIGHT***:	35 FT
MAXIMUM FRONT YARD COVERAGE BY PARKING:	40%

OFF STREET PARKING:	MINIMUM TWO (2) ENCLOSED OFF-STREET
	PARKING SPACES PER DWELLING UNIT.

ONE (1) ALONG S. 33RD W. AVE. STREET FRONTAGE, NOT TO EXCEED 32 SQUARE FEET EACH IN SIZE

- MEASURED AS THE LOT WIDTH AT THE BUILDING LINE, EXCEPT ON PIE SHAPED LOTS WHICH SHALL HAVE A MINIMUM AVERAGE LOT WIDTH OF 50 FEET.
- \*\* PROVIDED THAT A MINIMUM OF 10 FT. IS MAINTAINED BETWEEN DWELLING STRUCTURES, EXCLUDING OVERHANGS. PROVIDED THAT NO SIDE YARD SHALL BE LESS THAT THE WIDTH OF ANY UTILITY EASEMENT LOCATED WITHIN THE LOT ALONG A SIDE LOT LINE.
- \*\*\* GARAGES WHICH ACCESS THIS STREET SHALL BE SETBACK A MINIMUM OF 20 FEET.
- \*\*\*\* ARCHITECTURAL FEATURES MAY EXTEND A MAXIMUM OF FIVE (5) FEET ABOVE THE MAXIMUM PERMITTED BUILDING HEIGHT.

### LANDSCAPING & SCREENING

SIGNAGE:

INTERIOR FENCING OR WALLS SHALL NOT EXTEND BEYOND THAT POINT NEAREST THE STREET AT EACH END CORNER OF THE RESIDENCE. FENCES SHALL BE A WOOD PRIVACY, ORNAMENTAL IRON OR STOCKADE WITH BLACK CHAIN LINK. NO BARBED WIRE, MESHED OR OTHER METAL FENCING IS ALLOWED. NO FENCE OVER SIX FEET (6') TALL IS PERMITTED UNLESS APPROVED BY THE ARCHITECTURAL COMMITTEE FENCES LOCATED ON EXTERIOR SIDES OF CORNER LOTS SHALL NOT EXTEND BEYOND HALF WAY BETWEEN THE BUILDING LINE AND PROPERTY LINES.

FENCING ALONG SOUTH 33RD WEST AVENUE WILL BE DECORATIVE IN NATURE AND CONSISTENT WITH A RURAL SINGLE-FAMILY SUBDIVISION

### SECTION III. MEADOW CREEK PROPERTY OWNER'S ASSOCIATION

### A. FORMATION OF PROPERTY OWNERS' ASSOCIATION

THE OWNERS SHALL CAUSE TO BE FORMED THE MEADOW CREEK PROPERTY OWNERS' ASSOCIATION (THE "ASSOCIATION"). THE ASSOCIATION SHALL BE A PROPERTY OWNERS' ASSOCIATION COMPRISED OF THE OWNERS OF THE LOTS WITHIN MEADOW CREEK TO BE ESTABLISHED IN ACCORDANCE WITH THE STATUTES OF THE STATE OF OKLAHOMA, AND TO BE FORMED FOR THE GENERAL PURPOSES OF MAINTAINING FACILITIES THAT ARE FOR THE COMMON USE AND BENEFIT OF THE LOTS AS THE SAME MAY BE AGREED TO BY THE MEMBERS OF THE ASSOCIATION.

EVERY PERSON OR ENTITY WHO IS A RECORD OWNER OF THE FEE INTEREST OF A LOT SHALL BE A MEMBER OF THE ASSOCIATION. MEMBERSHIP SHALL BE APPURTENANT TO AND MAY NOT BE SEPARATED FROM THE OWNERSHIP OF A LOT.

### C. ASSESSMENT

EACH LOT OWNER SHALL BE SUBJECT TO ANNUAL AND SPECIAL ASSESSMENTS BY THE ASSOCIATION FOR THE PURPOSE OF IMPROVEMENT AND MAINTENANCE OF FACILITIES THAT, FROM TIME TO TIME, ARE FOR THE COMMON USE AND BENEFIT OF THE OWNERS OF THE LOTS AS THE SAME MAY BE AGREED TO BY THE MEMBERS OF THE ASSOCIATION.

### D. ASSOCIATION TO BE BENEFICIARY

WITHOUT LIMITATION OF SUCH OTHER POWERS AND RIGHTS AS THE ASSOCIATION MAY HAVE, THE ASSOCIATION SHALL BE DEEMED A BENEFICIARY OF THE VARIOUS COVENANTS, CONDITIONS AND RESTRICTIONS CONTAINED IN THIS DEED OF DEDICATION TO THE SAME EXTENT AS ALL OTHER BENEFICIARIES THEREOF, INCLUDING EACH LOT OWNER, TULSA COUNTY AND THE SUPPLIER OF ANY UTILITY OR OTHER SERVICE WITHIN THE ADDITION, AND SHALL HAVE THE RIGHT TO ENFORCE THESE COVENANTS AND AGREEMENTS.

### **PUD 839**

# Meadow Creek

PART OF THE NORTHWEST QUARTER OF THE NORTHWEST QUARTER (NW/4 NW/4) OF SECTION THIRTY-FOUR (34)
TOWNSHIP EIGHTEEN (18) NORTH, RANGE TWELVE (12) EAST, OF THE INDIAN MERIDIAN
A SUBDIVISION OF TULSA COUNTY, STATE OF OKLAHOMA

## DEED OF DEDICATION AND RESTRICTIVE COVENANTS (CONTINUED)

### **SECTION IV. PRIVATE RESTRICTIONS**

THE OWNER/DEVELOPER HEREBY IMPOSES THE FOLLOWING RESTRICTIONS AND COVENANTS FOR THE PURPOSE OF PROVIDING FOR THE ORDERLY DEVELOPMENT OF THE SUBDIVISION AND CONFORMITY AND COMPATIBILITY OF IMPROVEMENTS THEREIN, WHICH SHALL BE APPLICABLE TO THE LOTS AND SHALL BE COVENANTS RUNNING WITH THE LAND AND SHALL BE BINDING UPON THE OWNER/DEVELOPER, ITS SUCCESSORS AND ASSIGNS, AND SHALL BE ENFORCEABLE AS HEREINAFTER SET FORTH.

### A. ARCHITECTURAL COMMITTEE - PLAN REVIEW

- PLAN REVIEW. NO BUILDING, STRUCTURE, FENCE, WALL, PAVING, SWIMMING POOL, EXTERIOR LIGHTING, EXTERIOR ANTENNAE, OR FREE STANDING MAIL BOX SHALL BE ERECTED, PLACED OR ALTERED (INCLUDING EXTERIOR PAINTING) ON ANY LOT, AND NO SIDEWALK SHALL BE CONSTRUCTED UPON OR ADJACENT TO ANY LOT, UNTIL THE PLANS AND SPECIFICATIONS HAVE BEEN APPROVED IN WRITING BY THE OWNER/DEVELOPER OR ITS AUTHORIZED REPRESENTATIVES OR SUCCESSORS, WHICH ARE HEREINAFTER REFERRED TO AS THE "ARCHITECTURAL COMMITTEE". FOR EACH BUILDING, THE REQUIRED PLANS AND SPECIFICATIONS SHALL BE SUBMITTED IN DUPLICATE AND INCLUDE A SITE PLAN, FLOOR PLAN, EXTERIOR ELEVATIONS, DRAINAGE AND GRADING PLANS, SIDEWALK LOCATION AND DESIGN PLAN, EXTERIOR MATERIALS AND COLOR SCHEME. IN THE EVENT THE ARCHITECTURAL COMMITTEE FAILS TO APPROVE OR DISAPPROVE PLANS AND SPECIFICATIONS SUBMITTED TO IT AS HEREIN REQUIRED WITHIN TWENTY (20) DAYS AFTER SUBMISSION, THE PLANS SO SUBMITTED SHALL BE DEEMED APPROVED. THE DEVELOPMENT AND USE OF THE SUBJECT LOT SHALL THEREAFTER BE IN SUBSTANTIAL COMPLIANCE WITH THE APPROVED PLANS OR APPROVED AMENDMENTS THERETO. IN THE EVENT NO SUIT TO ENJOIN THE ERECTION OF THE BUILDING OR STRUCTURE OR THE MAKING OF AN ALTERATION HAS BEEN COMMENCED PRIOR TO THE 30TH DAY FOLLOWING COMPLETION THEREOF, APPROVAL OF THE ARCHITECTURAL COMMITTEE SHALL NOT BE REQUIRED AND THIS COVENANT SHALL BE DEEMED TO HAVE BEEN FULLY COMPLIED WITH.
- 2. COMMITTEE PURPOSE. THE ARCHITECTURAL COMMITTEE'S PURPOSE IS TO PROMOTE GOOD DESIGN AND COMPATIBILITY WITHIN THE SUBDIVISION AND IN ITS REVIEW OF PLANS OR DETERMINATION OF ANY WAIVER AS HEREINAFTER AUTHORIZED MAY TAKE INTO CONSIDERATION THE NATURE AND CHARACTER OF THE PROPOSED BUILDING OR STRUCTURE. THE MATERIALS OF WHICH IT IS TO BE BUILT, THE AVAILABILITY OF ALTERNATIVE MATERIALS, THE SITE UPON WHICH IT IS PROPOSED TO BE ERECTED AND THE HARMONY THEREOF WITH THE SURROUNDING AREA. THE ARCHITECTURAL COMMITTEE SHALL NOT BE LIABLE FOR ANY APPROVAL, DISAPPROVAL OR FAILURE TO APPROVE HEREUNDER, AND ITS APPROVAL OF THE POWERS AND DUTIES OF THE ARCHITECTURAL COMMITTEE SHALL BE TRANSFERRED TO THE HOMEOWNERS' ASSOCIATION UPON WRITTEN ASSIGNMENT TO THE APPLICABLE HOMEOWNERS' ASSOCIATION BY THE OWNER/DEVELOPER, AND THEREAFTER THE FOREGOING POWERS AND DUTIES SHALL BE EXERCISED BY THE BOARD OF DIRECTORS OF THE HOMEOWNERS' ASSOCIATION.

### B. FLOOR AREA

SINGLE STORY DWELLINGS SHALL HAVE A MINIMUM OF 2,000 SQUARE FEET OF FINISHED HEATED LIVING AREA. ONE AND ONE-HALF (1-1/2) OR TWO (2) STORY DWELLINGS SHALL HAVE A MINIMUM OF 2,500 SQUARE FEET OF FINISHED HEATED LIVING AREA; PROVIDED HOWEVER, THE FIRST FLOOR SHALL HAVE A MINIMUM OF 1,800 SQUARE FEET OF FINISHED HEATED LIVING AREA. THE COMPUTATION OF SQUARE FEET OF LIVING AREA SHALL EXCLUDE GARAGES, OPEN SPACES AND BREEZEWAYS.

### C. GARAGES

EACH DWELLING SHALL HAVE AN ATTACHED ENCLOSED GARAGE PROVIDING SPACE FOR A MINIMUM OF TWO AUTOMOBILES. CARPORTS ARE PROHIBITED. GLASS IN VEHICULAR ENTRY DOORS IS PROHIBITED UNLESS SPECIAL APPROVAL IS GRANTED BY THE ARCHITECTURAL COMMITTEE.

### D. FOUNDATIONS

THE EXTERIOR SURFACE OF ANY EXPOSED FOUNDATION, INCLUDING STEM WALLS, SHALL BE OF BRICK, STONE OR STUCCO.

### E. MASONRY

A MINIMUM OF 75% OF THE EXTERIOR SURFACE OF EXTERIOR WALLS (EXCLUDING WINDOWS AND DOORS) SHALL BE OF BRICK, NATURAL ROCK OR STUCCO. VINYL SIDING OF ANY EXTERIOR WALL IS PROHIBITED. THE ARCHITECTURAL COMMITTEE

MAY, IN THE PARTICULAR INSTANCE AND UPON WRITTEN REQUEST, APPROVE A WAIVER OF THE RESTRICTIONS SET FORTH IN THIS SUBSECTION.

### WINDOWS

NO MILL FINISHED WINDOWS SHALL BE PERMITTED ON ANY HOME IN MEADOW CREEK. HOWEVER, THE ARCHITECTURAL COMMITTEE MAY IN THE PARTICULAR INSTANCE AND UPON WRITTEN REQUEST APPROVE A WAIVER OF THE RESTRICTION SET FORTH IN THIS SUBSECTION.

### G. ROOF FLASHING

EXPOSED ROOF FLASHING, VENT PIPES AND CHIMNEY COVERS SHALL BE PAINTED.

### H. ROOF PITCH

NO DWELLING SHALL HAVE A ROOF PITCH OF LESS THAN 8/12, PROVIDED HOWEVER, THE ARCHITECTURAL COMMITTEE MAY, IN THE PARTICULAR INSTANCE AND UPON WRITTEN REQUEST, APPROVE A WAIVER OF THIS RESTRICTION TO PERMIT A DWELLING HAVING A FLAT ROOF AREA EQUAL TO NO MORE THAN TWENTY PERCENT (20%) OF THE AREA COVERED BY ALL ROOF SURFACES.

### I. ROOFING MATERIALS

ROOFS SHALL BE COMPOSITION SHINGLE ROOF - HERITAGE II, PROVIDED HOWEVER, IF FEDERAL, STATE, OR LOCAL LAWS PROHIBIT SUCH ROOFING OR SUBSTANTIALLY IMPAIR THE ENFORCEMENT OF THIS RESTRICTION OR IF HERITAGE II ROOFING IS NOT REASONABLY AVAILABLE, THE ARCHITECTURAL COMMITTEE MAY APPROVE FOR THE SUBDIVISION, SPECIFICATIONS FOR ALTERNATIVE ROOFING THAT IS HEAVY DUTY ORGANIC OR INORGANIC COMPOSITION SHINGLE AND WHICH SIMULATES A "WEATHERED WOOD" LOOK.

### J. ON-SITE CONSTRUCTION

NO EXISTING OR OFF-SITE BUILT DWELLING MAY BE MOVED ONTO OR PLACED ON ANY LOT.

### K. OUTBUILDINGS

ALL PLANS FOR TOOL SHEDS, HOBBYROOMS, OR OTHER OUTBUILDINGS SHALL BE APPROVED BY THE DEVELOPER, IN WRITING PRIOR TO CONTRUCTION; SHALL HAVE A MINIMUM OF 160 SQUARE FEET; AND SHALL CONFORM TO THE BASIC ARCHITECTURAL STYLING OF THE DWELLING, INCLUDING MASONRY REQUIREMENTS. ALL SUCH OUTBUILDINGS SHALL BE SHINGLED WITH THE SAME COLOR AND TYPE OF SHINGLE AS THE DWELLING. NO GARAGE OR OUTBUILDING ON ANY LOT SHALL BE USED AS A RESIDENCE OR LIVING QUARTERS. FURTHER, NO DETACHED STRUCTURE OR BUILDING FOR PURELY ORNAMENTAL OR OTHER PURPOSES SHALL BE ERECTED ON ANY PART OF ANY LOT WITHOUT THE PRIOR WRITTEN CONSENT OF THE DEVELOPER. NO BUILDING OF ANY TYPE SHALL BE MOVED ONTO ANY LOT OR COMMON AREA WITHOUT THE DEVELOPER'S (OR THE ASSOCIATION'S. AFTER THE TURNOVER DATE) PRIOR, WRITTEN CONSENT. ACCESSORY BUILDINGS IN THE AGGREGATE SHALL NOT COVER MORE THAN 20% OF THE AREA OF THE REAR YARD OR EXCEED 750 SQUARE FEET OF FLOOR AREA, WHICHEVER IS LESS. DETACHED ACCESSORY BUILDINGS SHALL BE LOCATED IN THE REAR YARD AND A MINIMUM OF 17.5' FROM ANY PROPERTY LINE.

### L. SWIMMING POOLS

ABOVE GROUND SWIMMING POOLS ARE PROHIBITED.

### M. FENCING OR WALLS WITHIN THE LOT.

FENCING OR WALLS WITHIN THE LOT SHALL NOT EXTEND BEYOND THE FRONT BUILDING LINE OF THE LOT, AND IF A DWELLING IS BUILT BEHIND THE FRONT BUILDING LINE OF A LOT, NO FENCE OR WALL MAY EXTEND BEYOND THAT POINT NEAREST THE STREET AT EACH END CORNER OF THE DWELLING. WITHIN CORNER LOTS, FENCING OR WALLS IN THE SIDE YARD ADJOINING THE STREET SHALL BE SET BACK A MINIMUM OF 20 FT. FROM THE SIDE LOT LINE. ELSEWHERE, FENCES OR WALLS WITHIN THE LOT SHALL BE OF WOOD, BRICK, STUCCO, NATURAL STONE OR WROUGHT IRON. CHAIN LINK, BARBED WIRE, MESHED OR OTHER METAL FENCING IS

SPECIFICALLY PROHIBITED. NO FENCE OR WALL WITHIN THE LOT SHALL EXCEED SIX FEET IN HEIGHT. THE ARCHITECTURAL COMMITTEE MAY, IN THE PARTICULAR INSTANCE AND UPON WRITTEN REQUEST, APPROVE A WAIVER OF THE FOREGOING RESTRICTIONS.

### N. ANTENNAS

EXTERIOR TELEVISION, "CB" RADIO OR OTHER TYPES OF ANTENNA SHALL BE PROHIBITED, PROVIDED HOWEVER, SATELLITE DISHES OR SIMILAR OUTSIDE ELECTRONIC RECEPTION DEVICES NOT EXCEEDING 20 INCHES IN DIAMETER MAY BE AFFIXED TO A REAR BUILDING WALL OR DORMER IF BELOW THE EAVE AND NOT VISIBLE FROM THE STREET VIEW OF THE DWELLING, AND THE SPECIFIC LOCATION OF THE SAME IS APPROVED BY TILE ARCHITECTURAL COMMITTEE. THE ARCHITECTURAL COMMITTEE MAY, IN THE PARTICULAR INSTANCE AND UPON WRITTEN REQUEST, APPROVE A WAIVER OF THE FOREGOING RESTRICTIONS.

### O. LOT MAINTENANCE

NO INOPERATIVE VEHICLE OR MACHINERY SHALL BE STORED ON ANY LOT, AND EACH LOT SHALL BE MAINTAINED IN A NEAT AND ORDERLY CONDITION FREE OF RUBBISH, TRASH, OR OTHER DEBRIS AND SHALL BE CUT, TRIMMED OR MOWED TO PREVENT UNSIGHTLY GROWTH OF WEEDS OR TALL GRASS.

### P. RECREATIONAL VEHICLES AND EQUIPMENT

NO BOATS, RECREATIONAL TRAILERS, PERSONAL WATER CRAFT, CAMPERS, MOTOR HOMES OR OTHER RECREATIONAL VEHICULAR EQUIPMENT, SHALL BE STORED, PLACED OR PARKED ON ANY STREET WITHIN THE SUBDIVISION OR ON ANY LOT, EXCEPT WITHIN AN ENCLOSED GARAGE.

### Q. TRAILERS, MACHINERY AND EQUIPMENT; COMMERCIAL VEHICLES

NO TRAILERS, MACHINERY OR EQUIPMENT, OR COMMERCIAL VEHICLES, SHALL BE STORED, PLACED OR PARKED ON ANY STREET WITHIN THE SUBDIVISION OR ON ANY LOT, EXCEPT WITHIN AN ENCLOSED GARAGE; PROVIDED HOWEVER, NOTHING HEREIN SHALL PROHIBIT THE PARKING OF VEHICLES, TRAILERS, MACHINERY OR EQUIPMENT WHEN BEING UTILIZED IN CONNECTION WITH SERVICES PERTAINING TO A RESIDENCE IN THE SUBDIVISION; FURTHER PROVIDED THAT NOTHING HEREIN SHALL PROHIBIT THE PARKING OF LIGHT TRUCKS WITHOUT COMMERCIAL SIGNAGE (MAXIMUM 3/4 TON).

### R. CLOTHESLINES AND TRASH RECEPTACLES

EXTERIOR CLOTHESLINE POLES OR OTHER OUTDOOR DRYING APPARATUS ARE PROHIBITED. GARBAGE CANS AND OTHER TRASH RECEPTACLES SHALL BE OUT OF VIEW FROM ANY ADJOINING STREET OR FROM ANY ADJOINING LOT EXCEPT DURING REASONABLE TIMES NECESSARY TO PERMIT CURBSIDE PICKUP.

### S. MAILBOXES

AS LONG AS A RURAL TYPE MAILBOX IS IN USE IN THE SUBDIVISION FOR U.S. POSTAL SERVICE, ALL MAILBOX PEDESTALS SHALL CONFORM IN DESIGN TO SPECIFICATIONS ESTABLISHED BY THE ARCHITECTURAL COMMITTEE. THE MAILBOX SHALL BE POSITIONED SO THAT THE FRONT FACE IS APPROXIMATELY SIX (6) INCHES IN FROM THE BASE OF THE CURB AND SIX (6) FEET FROM THE "INSIDE EDGE" OF THE DRIVEWAY. "INSIDE EDGE" SHALL MEAN THE EDGE OF THE DRIVEWAY WHICH BORDERS THE LARGEST CONTIGUOUS LOT AREA. THE TOP OF THE MAILBOX SHALL BE FORTY-TWO (42) INCHES FROM STREET LEVEL.

### SECTION V. ENFORCEMENT, DURATION, AMENDMENT AND SEVERABILITY

### A. ENFORCEMENT

1. THE RESTRICTIONS HEREIN SET FORTH ARE COVENANTS TO RUN WITH THE LAND AND SHALL BE BINDING UPON THE OWNERS, THEIR RESPECTIVE SUCCESSORS AND ASSIGNS. WITHIN THE PROVISIONS OF SECTION I. EASEMENTS AND UTILITIES AND SECTION II. PLANNED UNIT DEVELOPMENT

ARE SET FORTH CERTAIN COVENANTS AND THE ENFORCEMENT RIGHTS PERTAINING THERETO, AND ADDITIONALLY THE COVENANTS WITHIN SECTIONS I. AND II. WHETHER OR NOT SPECIFICALLY THEREIN SO STATED SHALL INURE TO THE BENEFIT OF AND SHALL BE ENFORCEABLE BY TULSA COUNTY, OKLAHOMA.

- 2. THE COVENANTS CONTAINED IN SECTION III. MEADOW CREEK PROPERTY OWNER'S ASSOCIATION SHALL INURE TO THE BENEFIT OF ANY OWNER OF A LOT IN "THE MEADOW CREEK" AND THE ASSOCIATION. IF THE UNDERSIGNED OWNERS OR THEIR SUCCESSORS OR ASSIGNS, SHALL VIOLATE ANY OF THE COVENANTS WITHIN SECTION III, IT SHALL BE LAWFUL FOR ANY OWNERS OF A LOT IN "THE MEADOW CREEK" OR THE ASSOCIATION TO MAINTAIN ANY ACTION AT LAW OR IN EQUITY AGAINST THE PERSON OR PERSONS VIOLATING OR ATTEMPTING TO VIOLATE ANY SUCH COVENANT, TO PREVENT HIM OR THEM FROM SO DOING OR TO COMPEL COMPLIANCE WITH THE COVENANT.
- 3. IN ANY JUDICIAL ACTION BROUGHT TO ENFORCE THE COVENANTS ESTABLISHED WITHIN THIS DEED OF DEDICATION, THE DEFENSE THAT THE PARTY INITIATING THE EQUITABLE PROCEEDING HAS AN ADEQUATE REMEDY AT LAW, IS HEREBY WAIVED. IN ANY JUDICIAL ACTION BROUGHT BY ANY OWNER OF A LOT IN THE MEADOW CREEK OR THE ASSOCIATION, WHICH ACTION SEEKS TO ENFORCE THE COVENANTS AND/OR TO RECOVER DAMAGES FOR THE BREACH THEREOF, THE PREVAILING PARTY SHALL BE ENTITLED TO RECEIVE REASONABLE ATTORNEY FEES AND COSTS AND EXPENSES INCURRED IN SUCH ACTION.

### B. DURATION

THESE RESTRICTIONS, TO THE EXTENT PERMITTED BY APPLICABLE LAW, SHALL BE PERPETUAL BUT IN ANY EVENT SHALL BE IN FORCE AND EFFECT FOR A TERM OF NOT LESS THAT THIRTY (30) YEARS FROM THE DATE OF THE RECORDING OF THIS DEED OF DEDICATION UNLESS TERMINATED OR AMENDED AS HEREINAFTER PROVIDED.

### C. AMENDMENT

THE COVENANTS CONTAINED WITHIN THE SECTION I. EASEMENTS AND UTILITIES AND SECTION V. ENFORCEMENT, DURATION, AMENDMENT, AND SEVERABILITY MAY BE AMENDED OR TERMINATED AT ANY TIME BY A WRITTEN INSTRUMENT THAT IS SIGNED AND ACKNOWLEDGED BY THE OWNERS OF THE LAND TO WHICH THE AMENDMENT OR TERMINATION IS TO BE APPLICABLE AND APPROVED BY THE TULSA METROPOLITAN AREA PLANNING COMMISSION, OR ITS SUCCESSORS, AND THE BOARD OF COUNTY COMMISSIONERS OF TULSA COUNTY, OKLAHOMA. THE COVENANTS CONTAINED WITHIN SECTION II. PLANNED UNIT DEVELOPMENT MAY BE AMENDED OR TERMINATED AT ANY TIME BY A WRITTEN INSTRUMENT SIGNED AND ACKNOWLEDGED BY THE OWNERS OF THE LAND TO WHICH THE AMENDMENT OR TERMINATION IS TO BE APPLICABLE AND APPROVED BY THE TULSA METROPOLITAN AREA PLANNING COMMISSION, OR ITS SUCCESSORS. NOTWITHSTANDING THE FOREGOING, THE COVENANTS CONTAINED WITHIN SECTION II. SHALL BE DEEMED AMENDED (WITHOUT NECESSITY OF EXECUTION OF AN AMENDING DOCUMENT) UPON APPROVAL OF A MINOR AMENDMENT TO PUD 839 BY THE TULSA METROPOLITAN AREA PLANNING COMMISSION OR ITS SUCCESSORS AND RECORDING OF A CERTIFIED COPY OF THE MINUTES OF THE TULSA METROPOLITAN AREA PLANNING COMMISSION OR ITS SUCCESSORS WITH THE TULSA COUNTY CLERK. THE COVENANTS WITHIN SECTION III AND IV MAY BE AMENDED OR TERMINATED AT ANY TIME WITH 60 PERCENT AGREEMENT OF ALL OWNERS OF LOTS WITHOUT APPROVAL FROM THE TULSA METROPOLITAN AREA PLANNING COMMISSION OR TULSA COUNTY. THE PROVISIONS OF ANY INSTRUMENT AMENDING OR TERMINATING COVENANTS SHALL BE EFFECTIVE FROM AND AFTER THE DATE IT IS PROPERLY RECORDED.

### D. SEVERABILITY

INVALIDATION OF ANY RESTRICTION SET FORTH HEREIN, OR ANY PART THEREOF, BY AN ORDER, JUDGMENT, OR DECREE OF ANY COURT, OR OTHERWISE, SHALL NOT INVALIDATE OR AFFECT ANY OF THE OTHER RESTRICTIONS OR ANY PART THEREOF AS SET FORTH HEREIN, WHICH SHALL REMAIN IN FULL FORCE AND EFFECT.


IN WITNESS WHEREOF, JENKS LAND, LLC, AN OKLAHOMA LIMITED LIABILITY COMPANY, HAS EXECUTED THIS INSTRUMENT ON THIS \_\_\_\_\_\_ DAY OF \_\_\_\_\_\_\_, 2016.

BY: \_\_\_\_\_ MIKE WALLACE, MANAGER

STATE OF OKLAHOMA )

COUNTY OF TULSA )

BEFORE ME, THE UNDERSIGNED, A NOTARY PUBLIC IN AND FOR SAID COUNTY AND STATE, ON THIS \_\_\_\_\_ DAY OF \_\_\_\_\_\_, 2016, PERSONALLY APPEARED MIKE WALLACE TO ME KNOWN TO BE THE IDENTICAL PERSON WHO SUBSCRIBED THE MAKE OF THE MAKER THEREOF TO THE FOREGOING INSTRUMENT, AS ITS MANAGER AND ACKOWLEDGED TO ME THAT HE EXECUTED THE SAME AS HIS FREE AND VOLUNTARY ACT AND DEED AS TO THE FREE AND VOLUNTARY ACT AND DEED OF SUCH CORPORATION FOR THE USES AND PURPOSES THEREIN SET FORTH THE DAY AND YEAR LAST ABOVE WRITTEN.



MY COMMISSION EXPIRES

PIRES JENNIFER MILLER, NOTARY PUBLIC

### **CERTIFICATE OF SURVEY**

I, DAN E. TANNER, A REGISTERED PROFESSIONAL LAND SURVEYOR IN THE STATE OF OKLAHOMA, DO HEREBY CERTIFY THAT I HAVE CAREFULLY AND ACCURATELY SURVEYED, SUBDIVIDED, AND PLATTED THE TRACT OF LAND DESCRIBED ABOVE, AND THAT THE ACCOMPANYING PLAT DESIGNATED HEREIN AS "MEADOW CREEK", A SUBDIVISION IN TULSA COUNTY, STATE OF OKLAHOMA, IS A REPRESENTATION OF THE SURVEY MADE ON THE GROUND USING GENERALLY ACCEPTED PRACTICES AND MEETS OR EXCEEDS THE OKLAHOMA MINIMUM STANDARDS FOR THE PRACTICE OF LAND SURVEYING.


WITNESS MY HAND AND SEAL THIS \_\_\_\_\_ DAY OF \_\_\_\_\_\_, 20



DAN E. TANNER
REGISTERED LAND SURVEYOR
OKLAHOMA NO. 1435

STATE OF OKLAHOMA )
) SS
COUNTY OF TULSA )

THE FOREGOING CERTIFICATE OF SURVEY WAS ACKNOWLEDGED BEFORE ME ON THIS \_\_\_\_\_ DAY OF \_\_\_\_\_ , 2016, BY DAN E. TANNER, AS A REGISTERED LAND SURVEYOR.



MY COMMISSION EXPIRES

JENNIFER MILLER, NOTARY PUBLIC

DEPARTMENT OF ENVIRONMENTAL QUALITY APPROVAL

THE TULSA COUNTY OFFICE OF THE DEPARTMENT OF ENVIRONMENTAL QUALITY HAS APPROVED THIS PLAT FOR THE USE OF PUBLIC WATER AND ON SITE SEWER SYSTEM ON THIS \_\_\_\_\_\_DAY OF\_\_\_\_\_\_\_, 2016.

ENVIRONMENTAL PROGRAM SPECIALIST
DEPARTMENT OF ENVIRONMENTAL QUALITY

SHEET 3 OF 3